

# **Site Overview** 5 GENE AVE PASADENA MD 21122



#### Location

Site Address 5 GENE AVE PASADENA MD

\$0

21122

Legal Information

LT 2 OR 1.2 ACRES 5 GENE AVE ELGENE ACRES

_	AA	•	•	

Owner Address 208 SANFORD AVE BALTIMORE Owner Name BARTOSZ, NORBERT P

Parcel No.

03-000-01214820

MD 21228 Owner Vesting Code

**Site Information** 

VACANT LAND Land Use Description RESIDENTIAL LOT Land Use Category

Zoning (Assessor) Acres (Assessor) 1.2 Acres (Calculated) 1.21 Lot SF (Assessor) 52.272 Lot SF (Calculated) 52.520

**Last Market Sale** 

Sale Price \$0 Sale Date Seller Name Deed Type Loan Amount

Value and Tax

Total Assd. Value \$116.167 Land Value \$0 Improvement Value \$0 Improvement % Property Tax \$1,184 Tax Year 2017

# **Property Characteristics**

**Building Area** 0 SF No. of Units No. of Stories Year Built

**Foreclosure Details** 

Stage **Document Type** 

Hazards

Flood Zone Wetland

**School Details** 

School District(s) Anne Arundel County Public

Schools



# Property Detail Report 5 GENE AVE PASADENA MD 21122

#### **Owner Information**

Owner Name 1 BARTOSZ, NORBERT P Owner Name 2 BARTOSZ B, L

Mailing Address 208 SANFORD AVE BALTIMORE Owner Type
MD 21228 Vesting Code --

Vesting Code Desc --

#### **Location Information**

Legal Description

LT 2 OR 1.2 ACRES 5 GENE AVE ELGENE ACRES

County ANNE ARUNDEL Parcel No. (APN) 03-000-01214820

FIPS Code 24003 Alternative APN -Census Trct/Blk 731204/4 Legal Book/Page -Twnshp-Rnge-Sect -- Map Reference --

Legal Land Lot 2 School District Anne Arundel County Public

Schools

Legal Block -- Subdivision --

#### **Last Market Sale Information**

Recording Date **New Construction** Sale Date 1st Mtg Amount Sale Price 1st Mtg Type Price Per SF 1st Mtg Doc. No. Price Per Acre Sale Doc. No. Deed Type Transfer Doc. No. Sale Type Seller Name Title Company Lender

#### **Last Transfer of Ownership**

Recording Date -- Book Number -- Doc. Number -- Page Number -- Doc. Type --

#### **Prior Sale Information**

Recording Date -- Sale Type -- Sale Date -- Transfer Doc. No. -- Sale Price -- New Construction -- Sale Doc. No. -- Title Company -- Seller Name -- Lender --

#### **Property Characteristics**

Building Area Total Rooms No. of Units Bedrooms No. of Stories Bathrooms Ω Year Built Basement YES Condition Basement Area Construction Heat Type Roof Type Air Cond. Type Roof Material Fireplace Parking Spaces

#### **Site Information**

Zoning	R1	Assessor Acreage	1.2
County Use Code	R	Calculated Acreage	1.21
County Use Code Desc.	VACANT RESIDENTIAL	Assessed Lot SF	52,272
Land Use Code	8001	Calculated Lot SF	52,520
Land Use Desc.	RESIDENTIAL-VACANT LAND	Assessor Lot W/D	/
Land Use Category	VACANT LAND	Topography	2

### Tax and Value Information

Tax Year	2017	Improvement Value	
Property Tax	\$1,184	Improvement %	
Tax Rate Code	000	Market Value Year	2017
Tax Exemption		Total Market Value	\$147,000
Assessed Year	2017	Land Market Value	147000
Assessed Value	\$116,167	Market Imprv. Value	
Land Value		AVM Value	

### **Hazard Information**

Flood Zone	 Flood Panel	
Flood Panel Date	 Wetland Type	
Wetland Classification		



# **Transaction History Report** 5 GENE AVE PASADENA MD 21122



# Bird's Eye Map View 5 GENE AVE PASADENA MD 21122

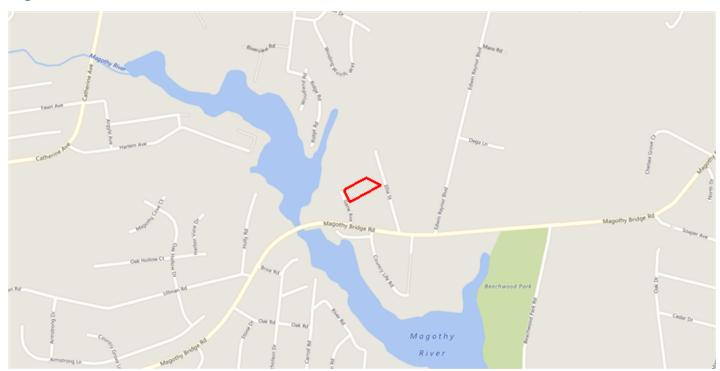
Bird's Eye is not available in this area.

Bird's Eye is not available in this area.

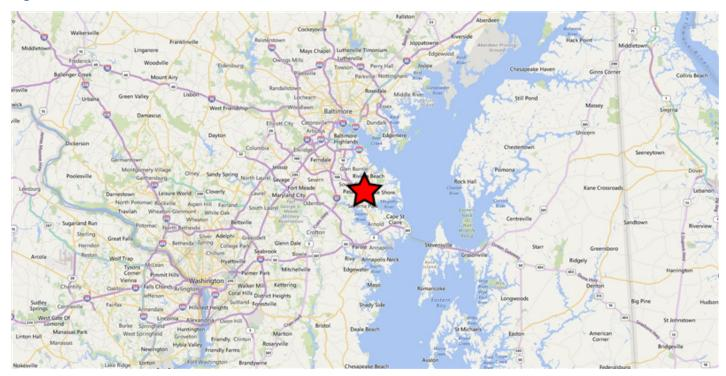


# Neighborhood & Regional Map 5 GENE AVE PASADENA MD 21122

## Neighborhood

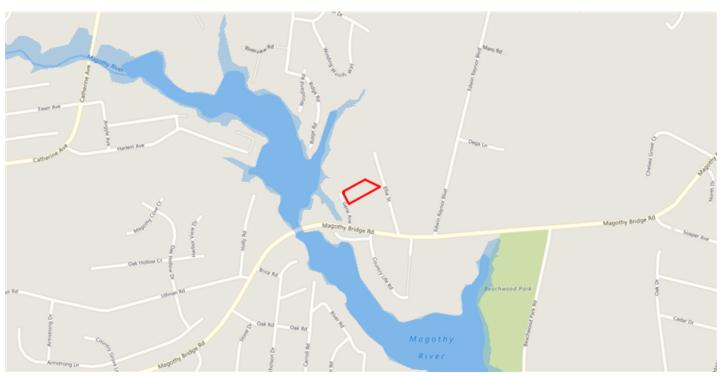


## Regional





# Flood Map Report 5 GENE AVE PASADENA MD 21122



## Legend

#### Flood Zone

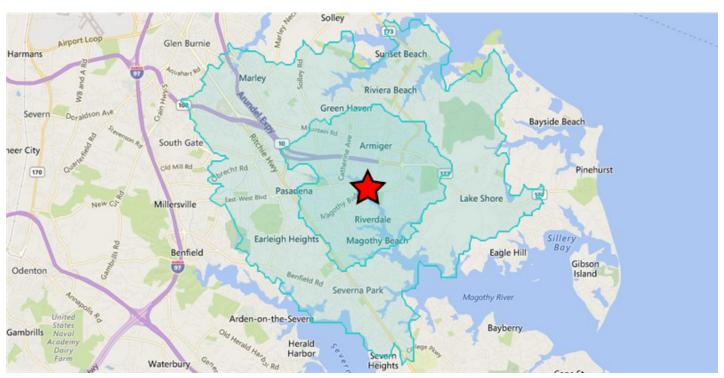
Floodway

1% Annual Chance Flood Hazard (100-Year)

0.2% Annual Chance Flood Hazard (500-Year)



# **Demographics**5 GENE AVE PASADENA MD 21122



### **Area and Density**

	5 Minutes	10 Minutes
Area (Square Miles)	8.89	38.42
Density(Population Per Square Mile)	3,078	2,731
General Population Characteristics		
	5 Minutes	10 Minutes
Male	13,537	51,826
Female	13,823	53,106
Density	3,078	2,731
Urban	27,360	104,932
Rural		

# **Population By Year**

	5 Minutes	10 Minutes
Population (1990)	18,202	84,011
Population (2000)	23,414	93,554
Population (2010)	25,785	98,792
Population (Current)	27,360	104,932
Population (5 Yr. Forecast)	28,484	109,201
Percent Growth (Current Yr./Previous		
Yr.)	5.92%	6.11%
Percent Forecast (5 Yr.	4.407	4.070/
Forecast/Current Yr.)	4.1%	4.07%
Population By Age		
	5 Minutes	10 Minutes
Median Age	39	41
Aged 0 to 5	1,910	7,282
Aged 6 to 11	2,196	8,287
Aged 12 to 17	2,405	8,827
Aged 18 to 24	2,280	8,430
Aged 25 to 34	3,497	12,566
Aged 35 to 44	3,832	13,791
Aged 45 to 54	4,403	16,399
Aged 55 to 64	3,665	14,436
Aged 65 to 74	2,141	9,398
Aged 75 to 84	769	3,916
Aged 85+	262	1,600
Total Population	27,360	104,932
Population By Race		
	5 Minutes	10 Minutes
White Alone	23,304	85,762
Black Alone	2,038	10,144
Asian Alone	672	3,336
Native American and Alaska Native	108	393
Alone	100	333
Other Race Alone	448	2,162
Two or More Races	790	3,135
Population By Ethnicity		
	5 Minutes	10 Minutes
Hispanic	1,155	5,224
White Non-Hispanic	22,670	83,174

Vacant Units

### **General Income Characteristics**

	5 Minutes	10 Minutes
Median Household Income	\$118,459	\$114,119
Total Household Income	\$1,253,631,350	\$4,899,683,252
Average Household Income	\$131,739	\$131,071
Per Capita Income	\$45,820	\$46,694
Avg Family Income	\$143,061	\$145,619
Family Income, Per Capita	\$43,500	\$44,426
Families by Income		
	5 Minutes	10 Minutes
Family High Income Avg	\$352,525	\$316,548
Under \$15,000	120	630
\$15,000 - \$24,999	93	505
\$25,000 - \$34,999	177	802
\$35,000 - \$49,999	341	1,474
\$50,000 - \$74,999	868	3,147
\$75,000 - \$99,999	1,046	3,546
\$100K - \$125K	1,119	3,628
\$125K - \$150K	901	3,256
\$150K - \$200K	1,263	4,659
Over \$200K	1,439	6,176
General Household Characteristics		
	5 Minutes	10 Minutes
Households (Current)	9,516	37,382
Families	7,367	27,823
Average Size of Household	2.86	2.78
Median Age of Householder	51	52
Median Value Owner Occupied	\$318,084	\$337,635
Median Rent	\$1,001	\$1,176
Median Vehicles Per Household	3	3
Housing Units	9,919	39,307
Owner Occupied Units	8,442	30,784
Renter Occupied Units	1,074	6,598

403

1,925

# Households by Income

	5 Minutes	10 Minutes
Under \$15,000	314	1,513
\$15,000 - \$24,999	262	1,419
\$25,000 - \$34,999	343	1,762
\$35,000 - \$49,999	565	2,569
\$50,000 - \$74,999	1,202	4,670
\$75,000 - \$99,999	1,353	5,008
\$100K - \$125K	1,368	4,566
\$125K - \$150K	1,069	3,874
\$150K - \$200K	1,454	5,320
Over \$200K	1,586	6,681
Total Households	9,516	37,382

# Households by Rent Value

	5 Minutes	10 Minutes
Under \$250	107	353
\$250-\$499	12	513
\$500-\$749	67	709
\$750-\$999	282	1,145
\$1,000-\$1,249	140	1,209
\$1,250-\$1,499	198	1,063
\$1,500-\$1,999	165	819
Over \$2,000	8	330
Total Renter Occupied Units	1,074	6,598

# Households by Year Built

	5 Minutes	10 Minutes
Median Year Built	1981	1977
Built 2010 or Later	1,041	4,263
Built 2000 to 2009	782	2,659
Built 1980 to 1989	3,399	8,219
Built 1970 to 1979	1,223	5,668
Built 1960 to 1969	1,013	5,258
Built 1950 to 1959	713	5,079
Built 1940 to 1949	328	2,073
Built 1939 or Earlier	1,136	4,649
Total Households (2000)	8,096	33,284
Total Households (2010)	9,002	35,322
Total Households (Current)	9,516	37,382
Total Households (5 Yr. Forecast)	9,908	38,916
Percent Growth (Current Yr./Previous	F FF0/	F 740/
Yr.)	5.55%	5.74%
Percent Forecast (5 Yr.	4.120/	4 4 4 0 /
Forecast/Current Yr.)	4.12%	4.11%

# Households by Inhabitants

	5 Minutes	10 Minutes
Median Size	3.13	3.01
1 Person	1,585	7,333
2 Person	3,036	11,853
3 Person	1,798	6,677
4 Person	1,915	6,939
5 Person	695	2,739
6 Person	278	1,043
7 or More Person	209	798
Total Households	9,516	37,382
Employment By Place Of Business		
	5 Minutes	10 Minutes
Total Employees	4,331	21,557
Total Establishments	482	2,057
Employment Travel Time		
	5 Minutes	10 Minutes
Work at Home	532	1,783
Travel Time under 15min	2,249	8,596
Travel Time 15-29min	5,450	19,50
Travel Time 30-59min	5,338	19,05
Travel Time 60-89min	867	3,793
Travel Time over 90min	391	1,503
Population	27,360	104,932
Education Attainment Over 25		
	5 Minutes	10 Minutes
Less than High School	1,580	6,879
High School	5,812	20,933
Some College	3,757	15,354
Associate's Degree	1,789	6,017
Bachelor's Degree	3,385	14,173
Master's Degree	1,863	6,913
Professional Degree	280	1,137
Doctorate Degree	103	700
Total Population	27,360	104,932

## **Retail Sales**

	5 Minutes	10 Minutes
Motor Vehicles		\$202,259,000
Furniture and Home Furnishings		\$16,127,000
Electrical and Appliances		\$14,402,000
Building Materials and Garden		\$12,847,000
Food and Beverage	\$55,889,000	\$202,256,000
Health and Personal Care		\$50,166,000
Gasoline Stations		\$46,326,000
Clothing and Accessories		\$22,982,000
Sporting Goods		\$7,698,000
General Merchandise		\$112,695,000
Miscellaneous		\$15,554,000
Nonstore Purchases		\$14,465,000
Food Services	\$50,771,000	\$204,747,000
Total Retail Sales	\$106,660,000	\$922,524,000
Consumer Expenditures		
	5 Minutes	10 Minutes
Total Consumer Expenditures	\$736,858,000	\$2,822,490,000
Crime Information Index (Range 0-200, US Ave	erage = 100)	
	5 Minutes	10 Minutes
Murder Index	89	91
Forcible Rape Index	137	130
Forcible Robbery Index	120	115
Aggravated Assault Index	71	87
Burglary Index	64	64
Larceny Index	108	111
Larceny Index Motor Vehicle Theft Index	108 96	111 96